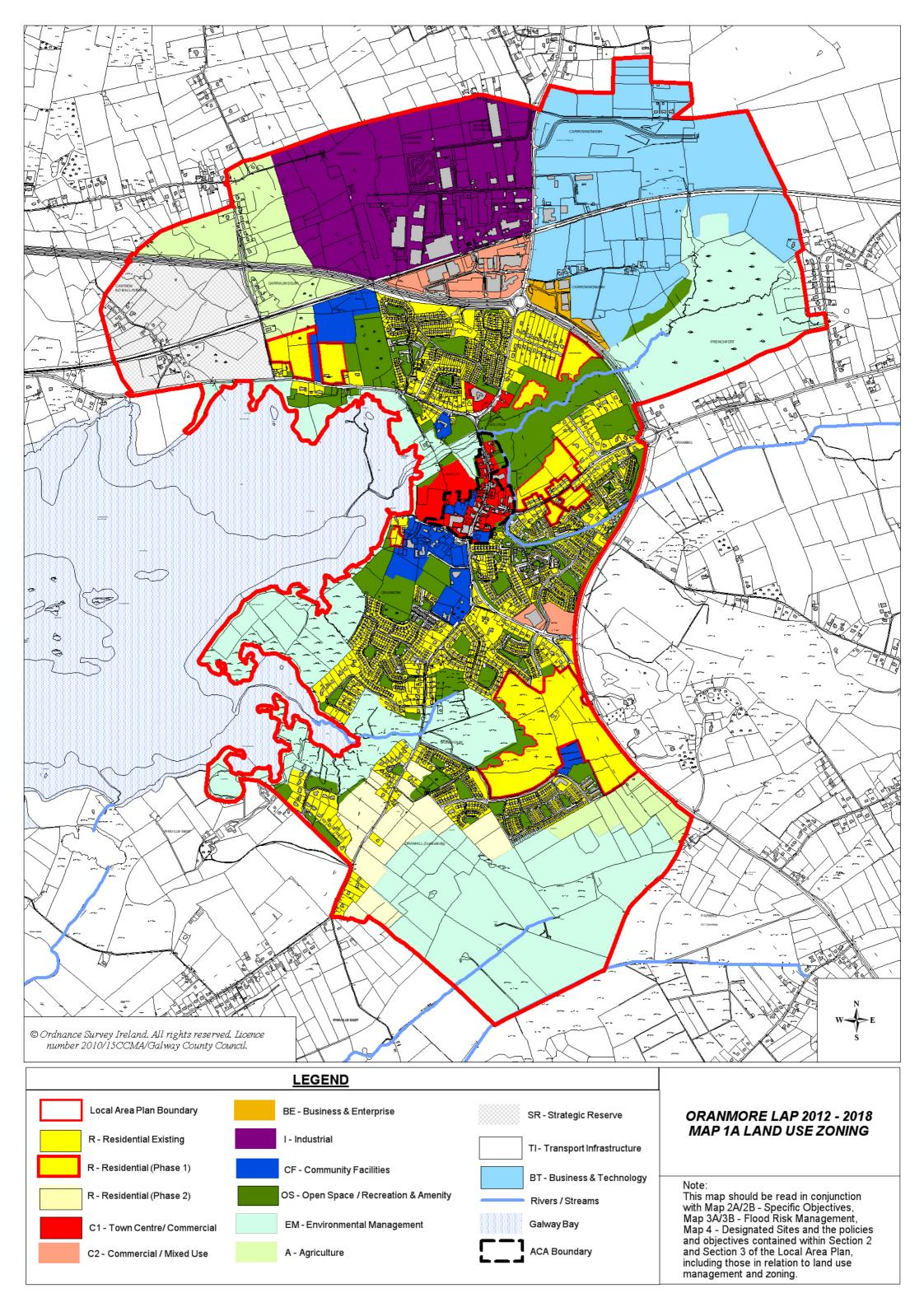
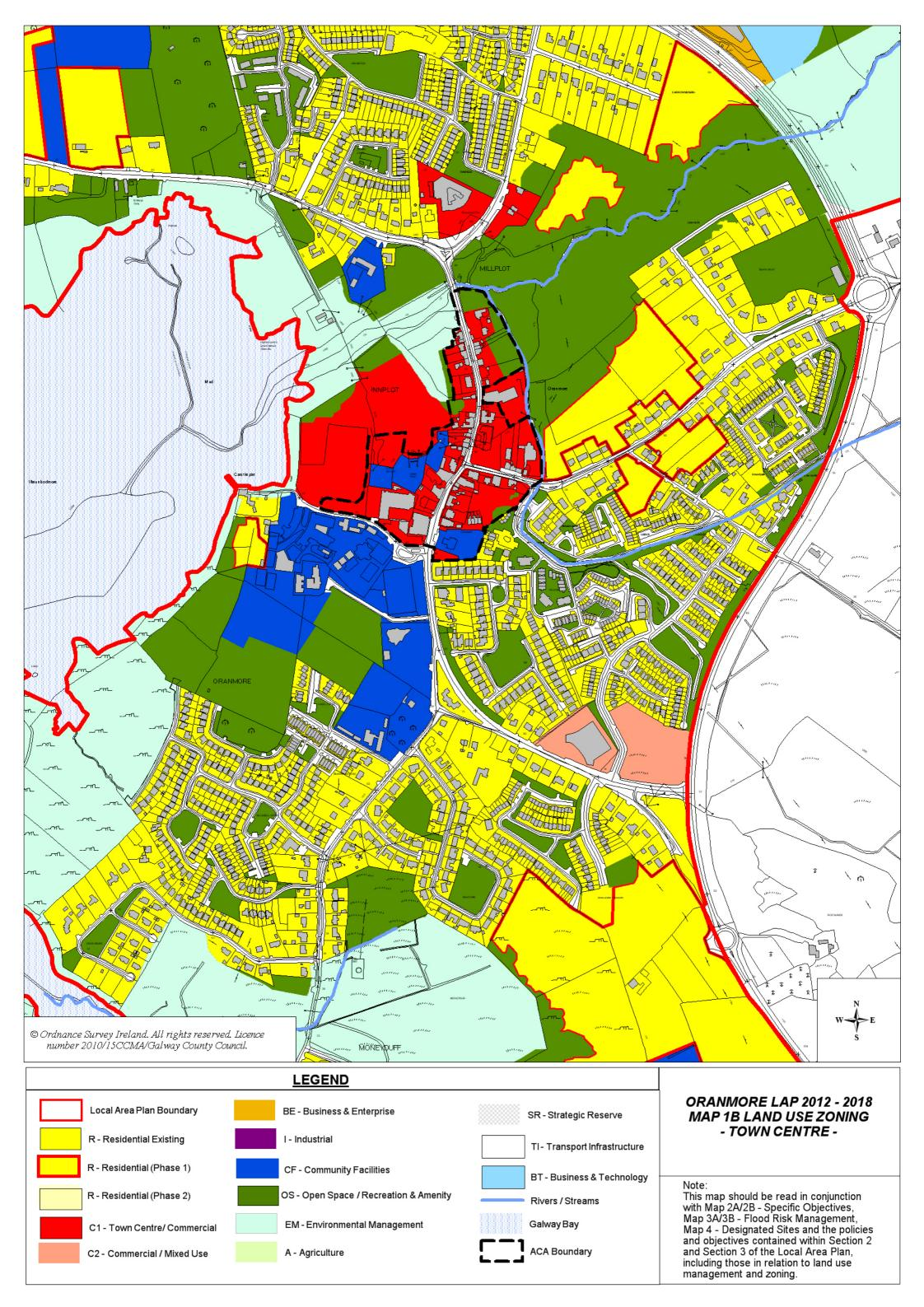
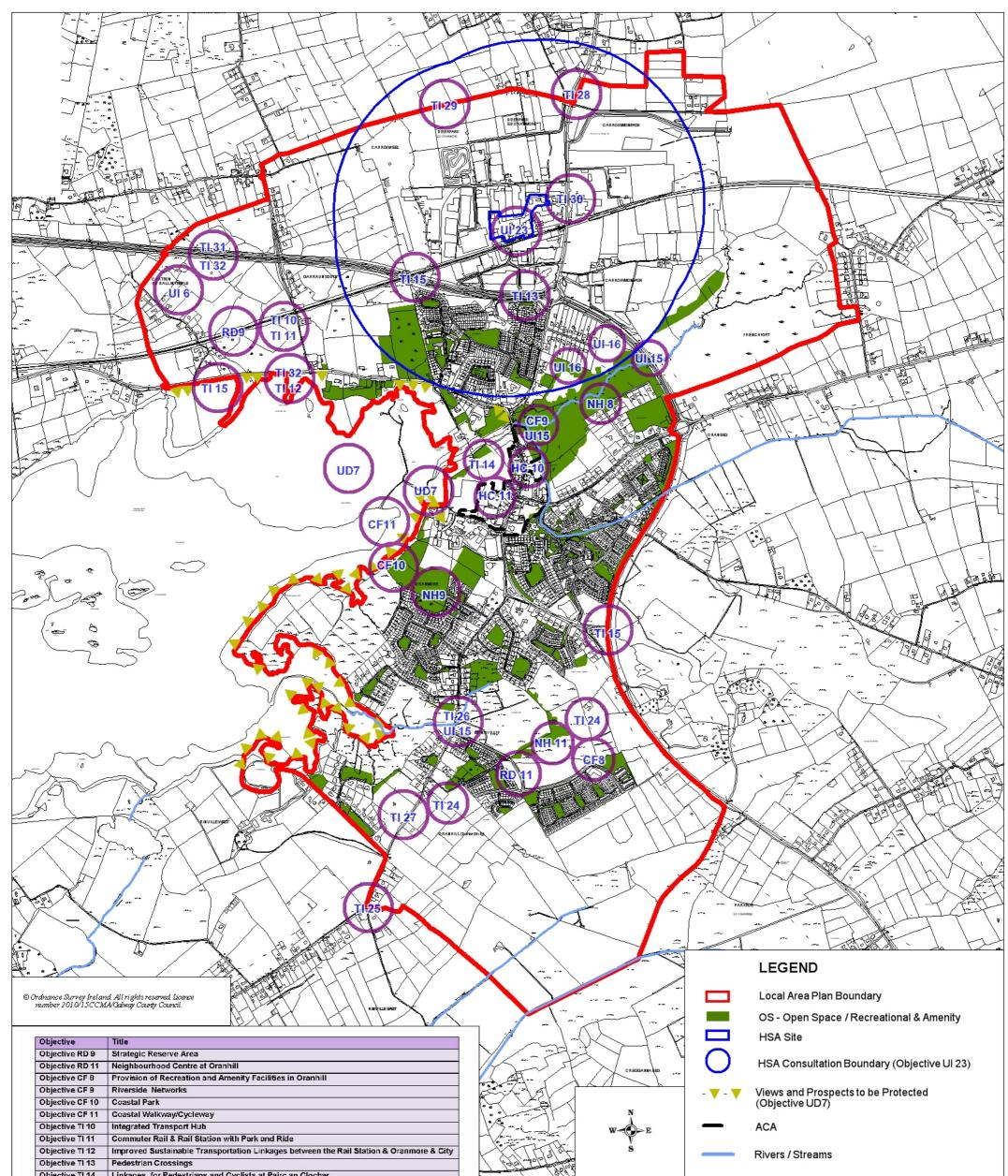
Annex A

Final Maps included in the adopted Oranmore Local Area Plan 2012 -2018







Objective CF 10	Coastal Park
Objective CF 11	Coastal Walkway/Cycleway
Objective TI 10	Integrated Transport Hub
Objective TI 11	Commuter Rail & Rail Station with Park and Ride
Objective TI 12	Improved Sustainable Transportation Linkages between the Rail Station & Oranmore & City
Objective TI 13	Pedestrian Crossings
Objective TI 14	Linkages for Pedestrians and Cyclists at Pairc an Clochar
Objective TI 15	Quality Bus Corridor
Objective TI 24	Oranhill Distributor Route
Objective TI 25	Oranhill Distributor Route - (Maree Road)
Objective TI 26	Junction Arrangement between Oranhill Distributor Route & Maree Road
Objective TI 27	Preserve/Improve Maree Road
Objective TI 28	Roundabout at Deerpark
Objective TI 29	Facilitate Northern Route from Deerpark Roundabout
Objective TI 30	Provide for Dual Carriageway and Pedestrian/Cycling Facilities
Objective TI 31	Upgrade of R446 and Interchange Frovision
Objective TI 32	Access Road to Rail Station (R338 to R446)
Objective UI 6	Provision of Infrastructural Corridor
Objective UI 15	Water Bodies and Watercourses
Objective UI 16	Lands North of Frenchfort Stream
Objective UI 23	Seveso Site Consultation Boundary
Objective UD 7	Views and Prospects (See Legend Above)
Objective HC 10	Architectural Conservation Area Appraisal and Management Plan
Objective HC 11	Conservation Works to Graveyard & Church Ruins
Objective NH 8	Frenchfort Stream Ecological Corridor
Objective NH 9	Protection of Trees and Hedgerows
Objective NH 11	Summer Botanical Survey for Lands at Moneyduff

ORANMORE LOCAL AREA PLAN 2012 - 2018 MAP 2A SPECIFIC OBJECTIVES

Refer to more detailed wording of the Specific Objectives in Section 3 of the Plan. Locations of objectives shown on Map 2A/2B are indicative only and objectives may also apply in other locations.

Note:

This map should be read in conjunction with Map 1A/1B - Land Use Zoning, Map 3A/3B - Flood Risk Management, Map 4 - Designated Sites and the policies and objectives contained within Section 2 and 3 of the Local Area Plan.